LAND FOR SALE 2.4+/- Acre Assemblage





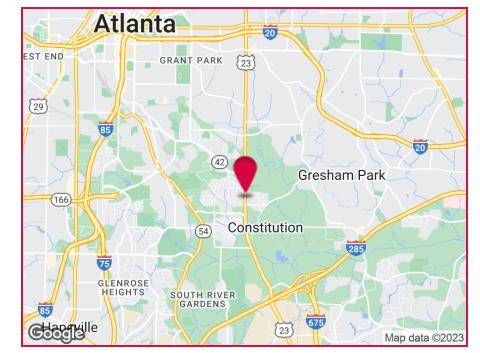
2030 Moreland Avenue , Atlanta, GA 30315

OFFERING SUMMARY

Lot Size: Zoning: 2.4 Acres C-2

PROPERTY HIGHLIGHTS

- Assemblage of 5 Lots
- 34,446+/- Cars Per Day
- Corner of Moreland Ave & Hillcrest Dr
- 98' Frontage on Moreland Ave
- 259' Frontage on Hillcrest Drive
- List of Permitted Uses Available



For More Information Contact:

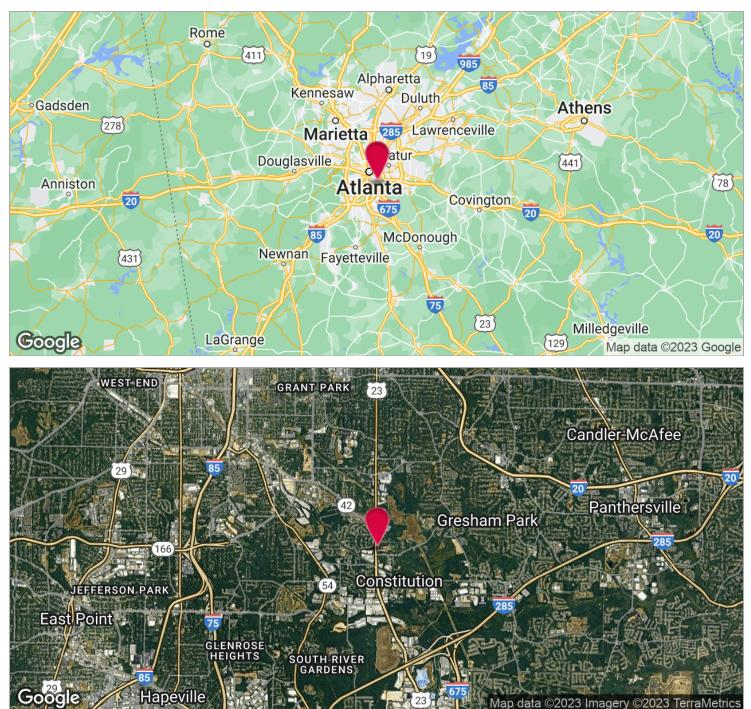
BRYAN MARSHBURN, SIOR, CCIM

Vice President 404.942.2044 bmarshburn@kingindustrial.com



LAND FOR SALE 2.4+/- Acre Assemblage 2030 Moreland Avenue , Atlanta, GA 30315





For More Information Contact:

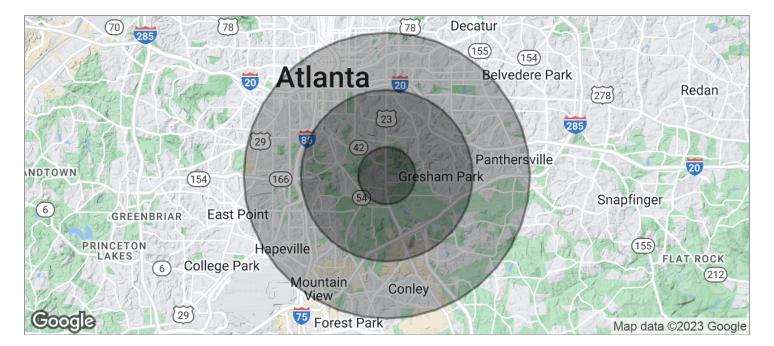
BRYAN MARSHBURN, SIOR, CCIM

Vice President 404.942.2044 bmarshburn@kingindustrial.com



LAND FOR SALE 2.4+/- Acre Assemblage 2030 Moreland Avenue , Atlanta, GA 30315





| POPULATION | 1 MILE | 3 MILES | 5 MILES |
|---------------------|-----------|-----------|-----------|
| TOTAL POPULATION | 7,335 | 62,336 | 200,430 |
| MEDIAN AGE | 29.3 | 33.8 | 34.1 |
| MEDIAN AGE (MALE) | 29.1 | 32.9 | 32.9 |
| MEDIAN AGE (FEMALE) | 28.7 | 33.0 | 34.8 |
| HOUSEHOLDS & INCOME | 1 MILE | 3 MILES | 5 MILES |
| TOTAL HOUSEHOLDS | 2,523 | 23,280 | 80,842 |
| # OF PERSONS PER HH | 2.9 | 2.7 | 2.5 |
| AVERAGE HH INCOME | \$33,123 | \$51,919 | \$54,509 |
| AVERAGE HOUSE VALUE | \$206,256 | \$200,050 | \$232,531 |
| RACE | 1 MILE | 3 MILES | 5 MILES |
| % WHITE | 10.9% | 21.7% | 25.2% |
| % BLACK | 85.9% | 72.8% | 66.7% |
| % ASIAN | 0.3% | 1.0% | 1.8% |
| % HAWAIIAN | 0.4% | 0.1% | 0.1% |
| % INDIAN | 0.1% | 0.2% | 0.2% |
| % OTHER | 1.2% | 2.6% | 4.0% |
| | | | |
| ETHNICITY | 1 MILE | 3 MILES | 5 MILES |

* Demographic data derived from 2020 ACS - US Census

For More Information Contact:

BRYAN MARSHBURN, SIOR, CCIM

Vice President 404.942.2044 bmarshburn@kingindustrial.com

