LAND FOR SALE 27.91 +/- Acres Available





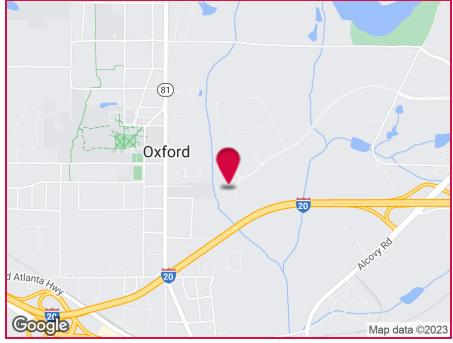
Aaron Drive & Keegan Court, Covington, GA 30014

OFFERING SUMMARY

Lot Size: 27.91 +/- Acres

PROPERTY HIGHLIGHTS

- All Utilities Available
- Zoned M2 Heavy Industrial, Covington
- Developed Industrial Park
- Sold in Individual Tracts or as Assemblage



For More Information Contact:

DOUG BURGGRAAF

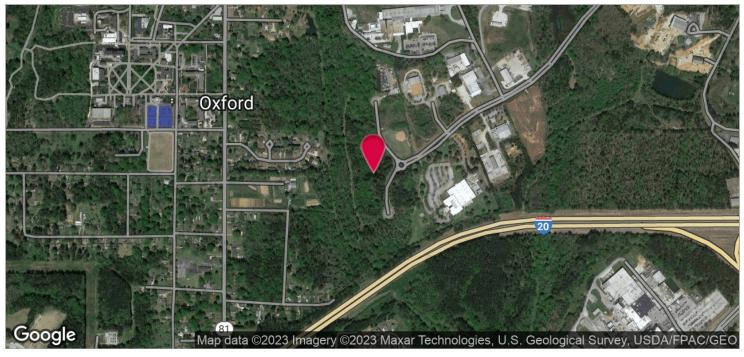
Vice President 770.601.3620 dburggraaf@kingindustrial.com

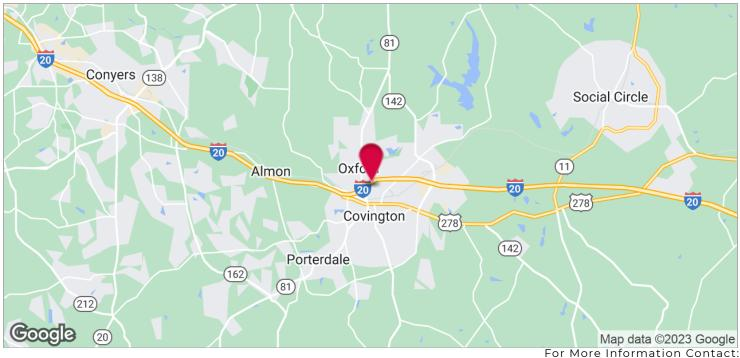


LAND FOR SALE 27.91 +/- Acres Available









DOUG BURGGRAAF

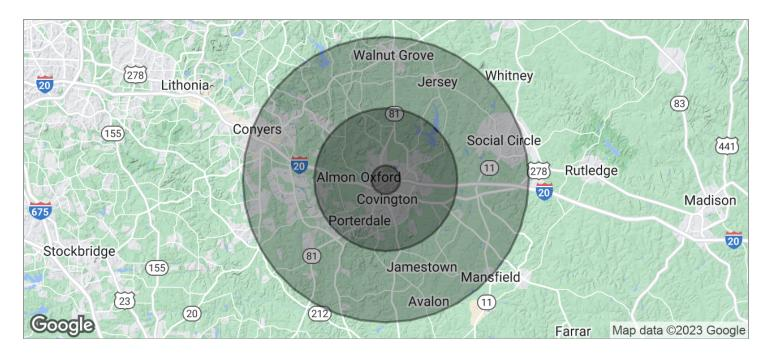
Vice President 770.601.3620 dburggraaf@kingindustrial.com



LAND FOR SALE 27.91 +/- Acres Available







POPULATION	1 MILE	5 MILES	10 MILES
TOTAL POPULATION	2,631	36,980	130,083
MEDIAN AGE	24.8	33.2	34.3
MEDIAN AGE (MALE)	25.1	30.7	32.1
MEDIAN AGE (FEMALE)	24.5	35.0	35.8
HOUSEHOLDS & INCOME	1 MILE	5 MILES	10 MILES
TOTAL HOUSEHOLDS	747	12,708	45,038
# OF PERSONS PER HH	3.5	2.9	2.9
AVERAGE HH INCOME	\$48,216	\$59,421	\$61,927
AVERAGE HOUSE VALUE	\$167,162	\$185,877	\$181,889
RACE	1 MILE	5 MILES	10 MILES
RACE % WHITE	1 MILE 46.1%	5 MILES 55.8%	10 MILES 53.9%
% WHITE	46.1%	55.8%	53.9%
% WHITE % BLACK	46.1% 42.4%	55.8% 39.2%	53.9% 40.8%
% WHITE % BLACK % ASIAN	46.1% 42.4% 8.6%	55.8% 39.2% 1.5%	53.9% 40.8% 1.3%
% WHITE % BLACK % ASIAN % HAWAIIAN	46.1% 42.4% 8.6% 0.0%	55.8% 39.2% 1.5% 0.0%	53.9% 40.8% 1.3% 0.0%
% WHITE % BLACK % ASIAN % HAWAIIAN % INDIAN	46.1% 42.4% 8.6% 0.0% 0.0%	55.8% 39.2% 1.5% 0.0% 0.3%	53.9% 40.8% 1.3% 0.0% 0.5%

^{*} Demographic data derived from 2020 ACS - US Census

For More Information Contact:

DOUG BURGGRAAF

Vice President 770.601.3620 dburggraaf@kingindustrial.com

