LAND FOR SALE 0.35 +/- Acres





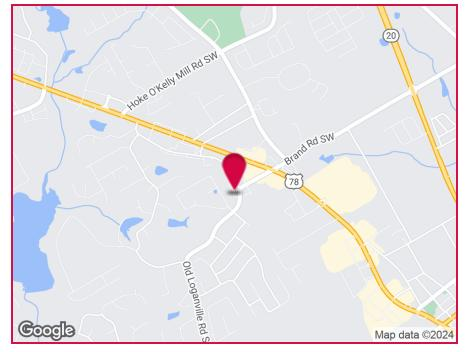
205 Old Loganville Road, Loganville, GA 30052

OFFERING SUMMARY

Lot Size: 0.35 Acres

PROPERTY HIGHLIGHTS

- .35+/- Acre Fully Developed Lot
- All Utilities Are Available
- Engineered for 5,625+/- SF Building Footprint
- Zoned O&I
- Ready To Start Building



For More Information Contact:

JASON MCCART, SIOR

Senior Vice President 770.601.5451 jmccart@kingindustrial.com

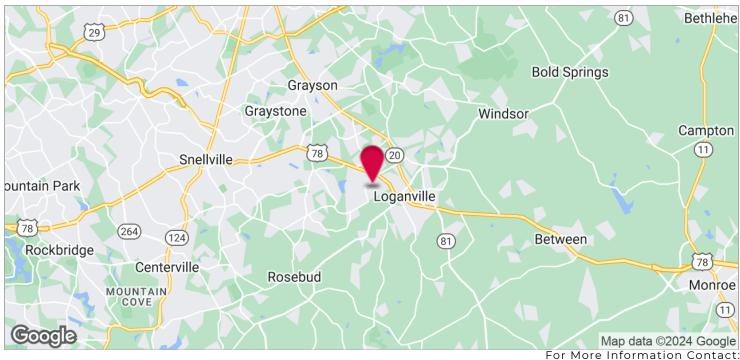


LAND FOR SALE 0.35 +/- Acres



205 Old Loganville Road, Loganville, GA 30052





JASON MCCART, SIOR

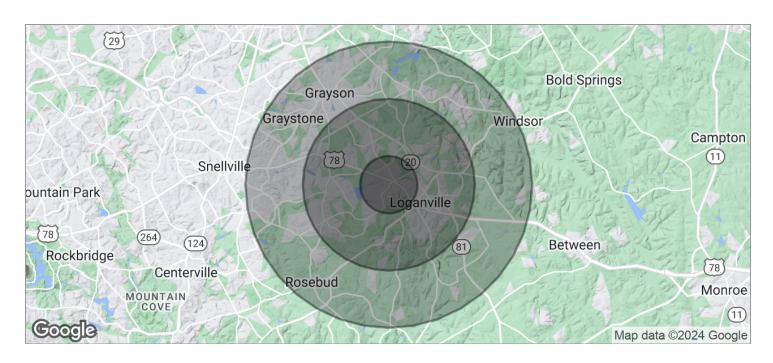
Senior Vice President 770.601.5451 jmccart@kingindustrial.com



LAND FOR SALE 0.35 +/- Acres



205 Old Loganville Road, Loganville, GA 30052



POPULATION	1 MILE	3 MILES	5 MILES	
TOTAL POPULATION	4,122	27,868	75,780	
MEDIAN AGE	34.5	35.2	35.3	
MEDIAN AGE (MALE)	32.9	33.4	33.6	
MEDIAN AGE (FEMALE)	35.7	36.5	36.5	
HOUSEHOLDS & INCOME	1 MILE	3 MILES	5 MILES	
TOTAL HOUSEHOLDS	1,430	9,599	25,508	
# OF PERSONS PER HH	2.9	2.9	3.0	
AVERAGE HH INCOME	\$75,774	\$74,660	\$75,891	
AVERAGE HOUSE VALUE	\$249,863	\$228,267	\$224,764	
DAGE	4.840.5	2 MILES	5 MILES	
RACE	1 MILE	3 MILES	J WILLS	
% WHITE	59.8%	66.4%	67.3%	
% WHITE	59.8%	66.4%	67.3%	
% WHITE % BLACK	59.8% 32.8%	66.4% 25.5%	67.3% 24.8%	
% WHITE % BLACK % ASIAN	59.8% 32.8% 3.8%	66.4% 25.5% 3.4%	67.3% 24.8% 3.0%	
% WHITE % BLACK % ASIAN % HAWAIIAN	59.8% 32.8% 3.8% 0.0%	66.4% 25.5% 3.4% 0.0%	67.3% 24.8% 3.0% 0.0%	
% WHITE % BLACK % ASIAN % HAWAIIAN % INDIAN	59.8% 32.8% 3.8% 0.0% 0.1%	66.4% 25.5% 3.4% 0.0% 0.3%	67.3% 24.8% 3.0% 0.0% 0.3%	

^{*} Demographic data derived from 2020 ACS - US Census

For More Information Contact:

JASON MCCART, SIOR

Senior Vice President 770.601.5451 jmccart@kingindustrial.com

